Employment Site Allocation: E14 - Hill Farm, 82 Hayfield Hill, Cannock Wood

Reason

To reflect the intention of Policy SO7.7: Amendments to the Green Belt on the Policy Map:



E14

Hill Farm

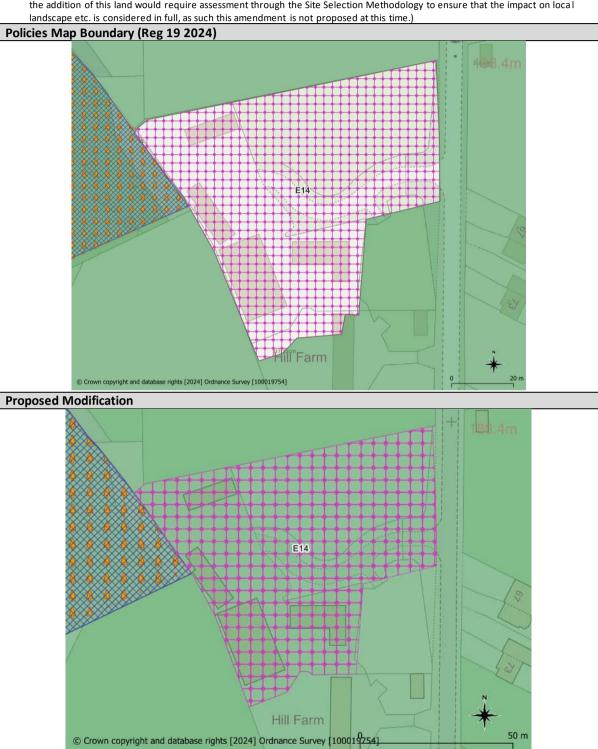
© Crown copyright and database rights [2024] Ordnance Survey [100019754]

Employment Site Allocation: E14 - Hill Farm, 82 Hayfield Hill, Cannock Wood

Reason

To reflect modifications proposed to the Policies Map through representation to the Regulation 19 Consultation (A0072)

• Amendment to the western and southern boundary of the site to reflect the correct site boundary. (Note: an additional amendment was requested to include additional land to the east of the site, it is of the Council's opinion that the addition of this land would require assessment through the Site Selection Methodology to ensure that the impact on local landscape etc. is considered in full, as such this amendment is not proposed at this time.)



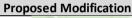
Site of Biological Importance (All)

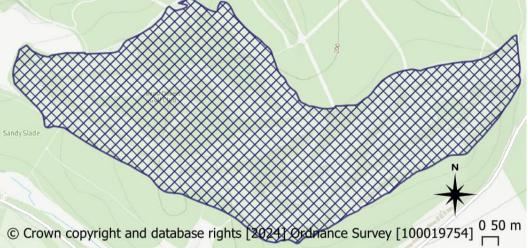
Reason

To alter the colour representing the any Sites of Biological Importance to make them more visible on the Policies Map

• Following comments from Consultation Events regarding discerning between the different designations on the map.

Policies Map (Reg 19 2024) © Crown copyright and database rights [2024] Ordnance Survey [AC0000849986]





Strategic Green Space Network (All)

Reason

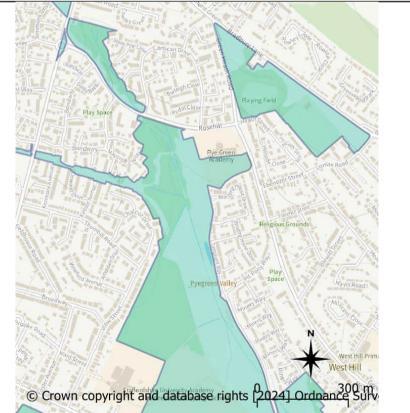
To alter the colour representing the any areas of the Strategic Green Space Network to make them more visible on the Policies Map

• Following comments from Consultation Events regarding discerning between the different designations on the map.

Policies Map (Reg 19 2024)



Proposed Modification



Local Nature Reserve (All)

Reason

To alter the colour representing the Local Nature Reserve sites to make them more visible on the Policies Map

